National Library of Spain

Biblioteca Nacional de España

http://www.bne.es Paseo de Recoletos 20-22; 28071 Madrid Cartography

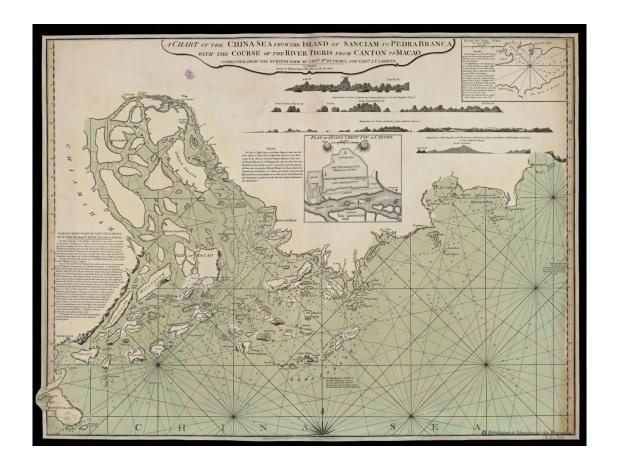
• 1750-1800

A Chart of the China Sea from the Island of Sanciam to Pedrabranca: with the course of the river Tigris from Canton to Macao. Corrected from the surveys made by Captain Joseph Huddart and Captain John Paskall Larkins.

London: Printed for Robert Sayer, Fleet Street, as the Act directs, [1750-1800]

[Pr.; English; engraving, 61 x 82 cm

MR/6/I SERIE 53/0791002002037



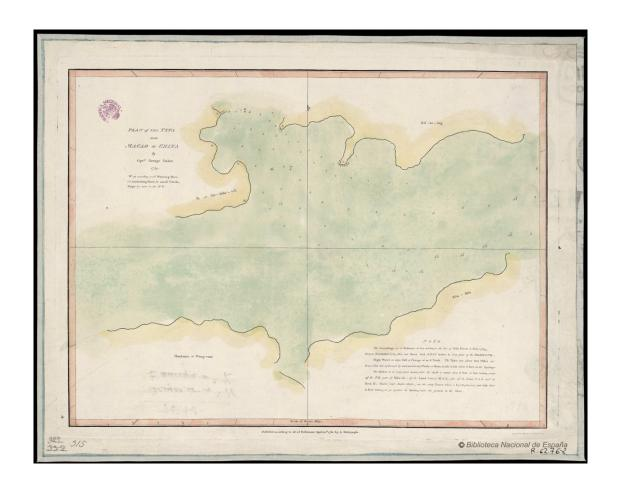
BAKER, George [Captain]

Plan of the Typa [Taipa] near Macao in China.

[London]: Published according to Act of Parliament by A. Dalrymple, April 30th. $1780\,$

[Pr.; English; hand colored, 30 x 40cm]

MR/6/I Serie 53/312



HARMER, Thomas.

Chart of the Strait of Solor [Eastern Indonesia]: From a Portuguese Manuscript used by the Portuguese of Macao in the Navigation to Timor.

[London]: Published according to Act of Parliament by A. Dalrymple, 1781.

[Pr.; watercolor; 40 x 25cm]

MR/6/I SERIE 53/254



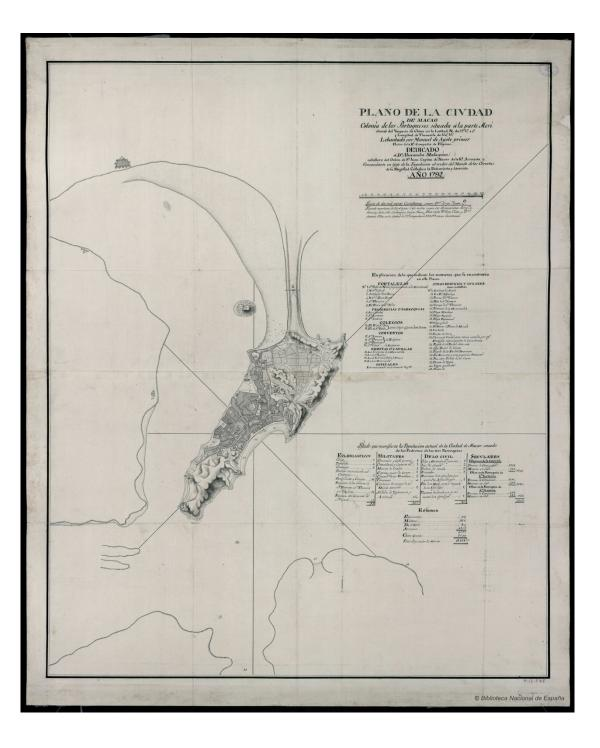
AGOTE, Manuel de.

Plan of the city of Macao colony of the Portuguese.

[Plano de la ciudad der Macao colonia de los Portugueses.]

[Ms.; Spanish]

MR/42/488



AGOTE, Manuel de

Three continuous maps with a "Plan of the River through which on navigate with small boats from Macao to Canton".

[Plano del Rio per lo qual se navega com Embarcaciones menores entre Macao y Canton.]

[Ms.; Spanish; 168 x 84 cm]

MR/42/487

